

The Floods of 2012 District 1 Duluth

Prepared for the Freight and Logistics
December 6, 2019
John Cavanaugh
Training and Development Specialist
District One – Duluth

Your Destination... Our Priority





















Overview:

- Describe Impacts from the Event
- Describe The D1 District Emergency Operation Center
- Communication Methods
- Lessons Learned



















Emergency Declarations

- State of Minnesota
- Carlton County
- Lake County
- City of Duluth
- City of Moose Lake
- City of Wrenshall



















Statistical Information

Thomson Dam

Summer 580 to 1,000 cfs


Spring Runoff 10,000 cfs

Alarms sound 25,000 cfs

Spike 55,000 cfs

Note: during the April 1, 1979, previous high was 39,600 cfs.

For comparison, Niagara Falls carries 100,000 cfs













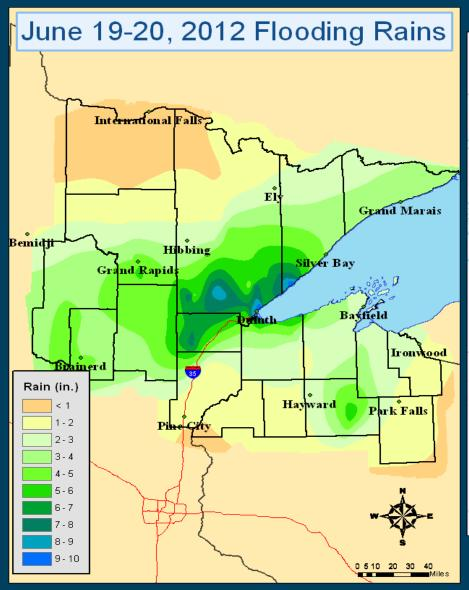


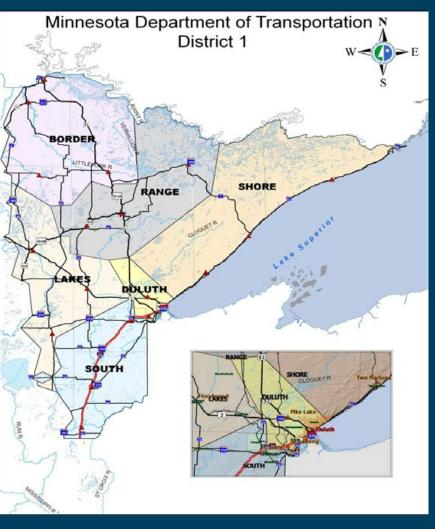






What happened?









































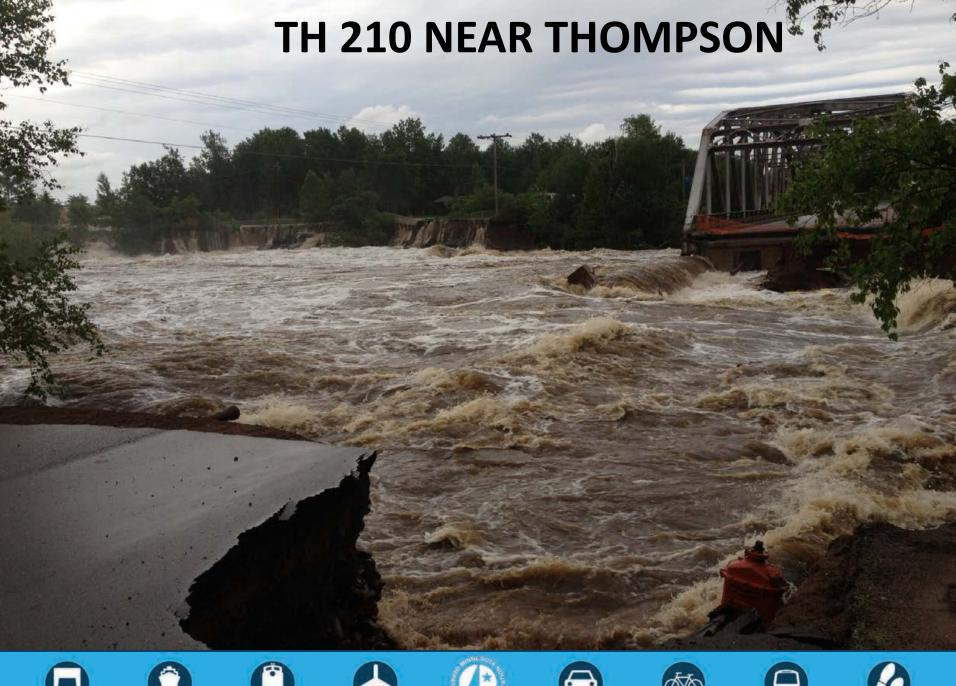




















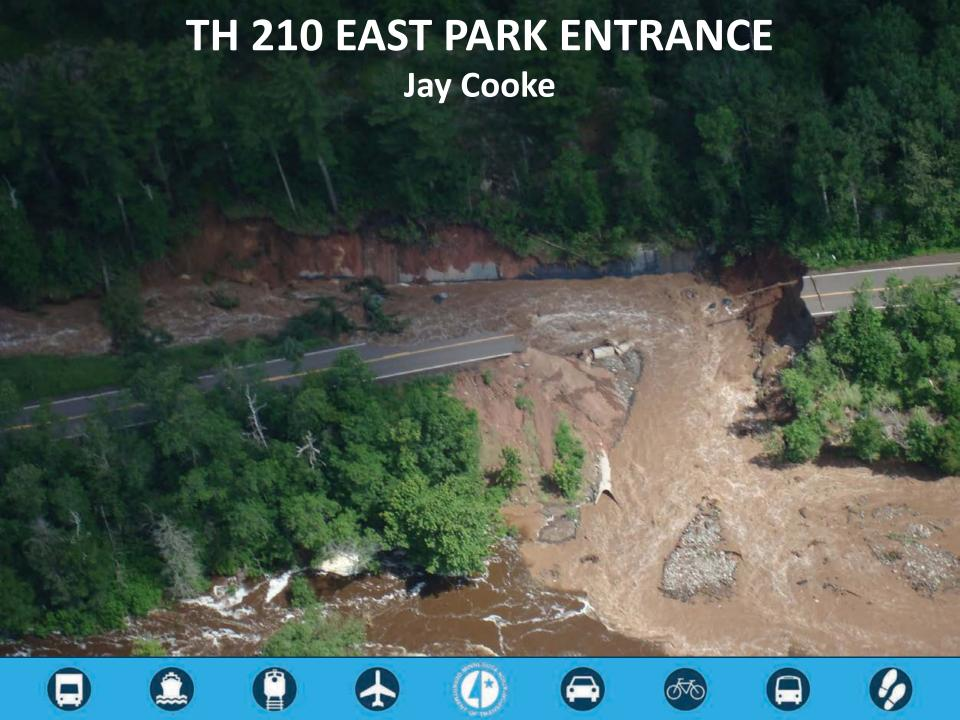


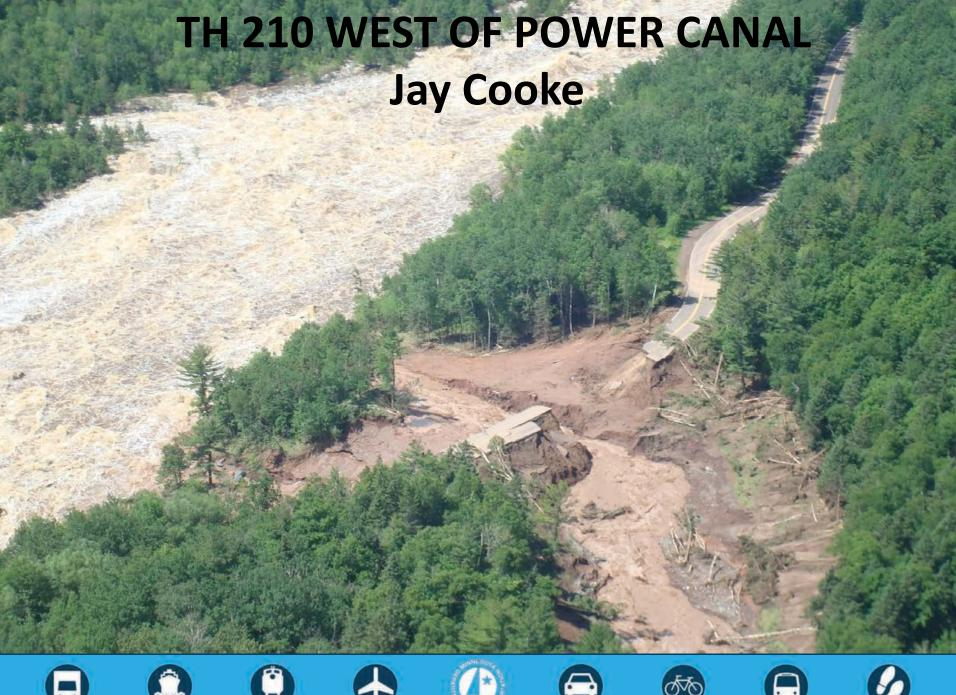























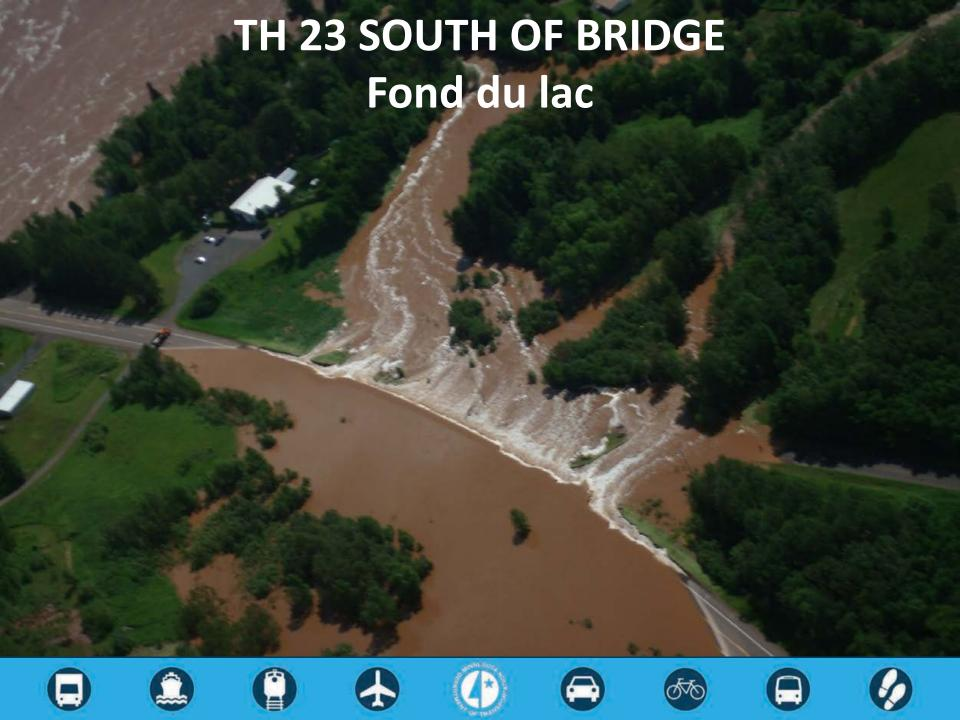












TH 23 Fond du Lac















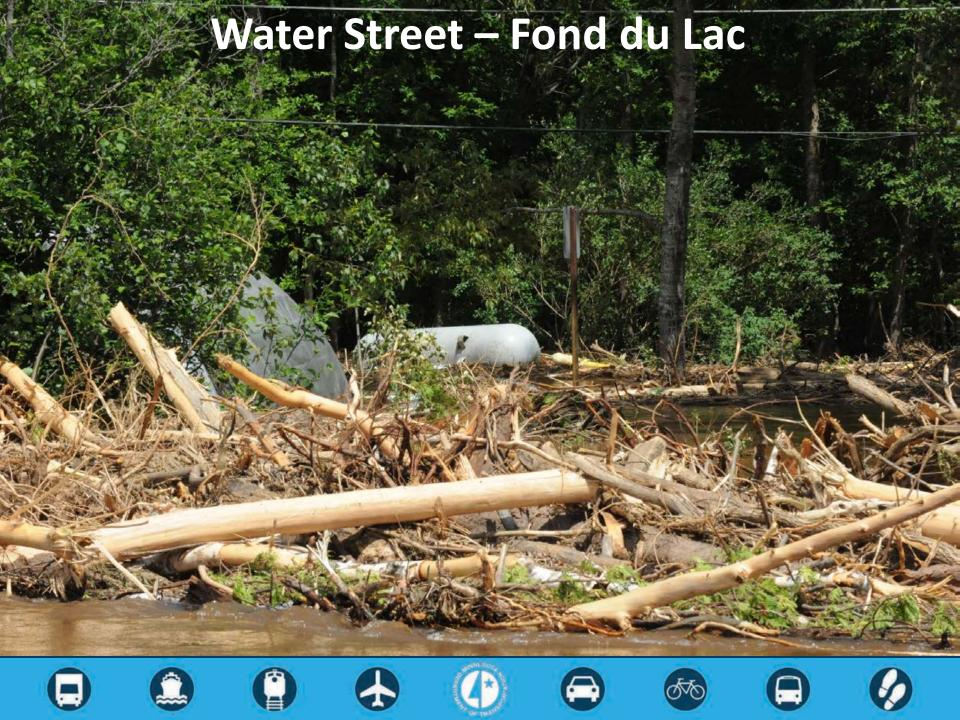














Initial Response

- Close roads as safety became compromised.
 - Up to 26 closures at one time
 - Many had no detours
 - Flooding was so widespread that MnDOT and local agencies ran out of signs
 - Personnel at barricades 24/7
- Get roads open



















Local Stories



















The missing truck.....





















Incident Command Structure

- MnDOT EOC
- Local EOC's
- Tactical Response Teams
 - Individual Emergency Repairs
 - Bridge Assessments
 - Corridor Assessments
 - Detour Signing Crews
 - Engineering Investigations
 - Bridge design
 - Foundation design
 - Environmental assessment



















Incident Command Structure



Incident Commander

Safety

Public Information

Liaison

Operations

Planning

Logistics

Finance


























Maintenance Team:

- Close for safety
- Clean up
- Open when safe



































Communications

- Media Releases
- Interviews
- Web site
- Phone Calls
- Emails
- · Constant Updates for Leadership
- Local Meetings

Your Destination...Our Priority



















Flood Incidents - District1

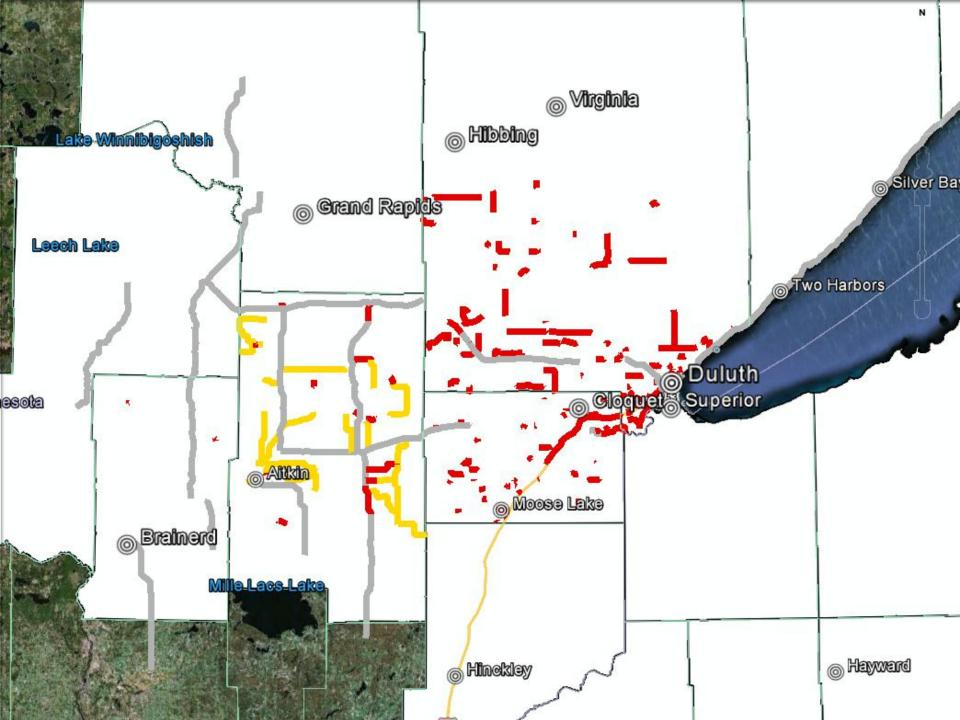












Closure List Updated and Distributed Regularly

Time	HWY	RP start	RP end	From	То	Status	Description
Time	2	220.7	232	Floodwood	Brookston	Completely under water 1-2' MSP has closed	From floodwood to brookston
	2	220.7	232	Proctor	I-35 (Thompson Hill)	down bound from Proctor into Duluth closed -	Up bound is open (East) - now closed 2:44 pm
	_				. 55 (west also closed 2:44 pm	op sound is open (East) non siesed Erripin
	2			Iron Horse Saloon	To the Train	Proctor from Iron Horse Saloon to golf course	
	_				To the Trum	(the train) closed	
	23			TH39 Gary New Duluth to		completely closed evacuating community	
				1/10th mile south of the		completely flooded and St. Louis River bridge	
				St. Louis River in Fond du		closed	
				lac			
	33	9		White Pine River	North of Cloquet	closed 3' water over the Rd	
	33	13.5			'	Both lanes - 6" deep water	signing water across road markers (open) - 7:00 p.m.
	33	17				Road open	Moving water over the road
	39			west bound by McQuen St.		traffic control devices at washout	single lane
				, , , , , , , , , , , , , , , , , , , ,			
	53			NB & SB @ Maple Grove Rd	Near Miller Mall	Water over road. All lanes closed.	Opened at 22:25 on 6-20-12
	53	26		Hellwig Creek		Open but check	Water up to the bridge
	61			at Knife River		closed with detour in place	
	61			at Silver Creek Tunnel		open with shoulder damage	
	65	107	112	8 miles south of McGregor	12 miles south of	completely shut down 1-3' water over rdwy	
					McGregor	could see washouts	
	65	145.95		1 mi. s. of Jacobson		culvert failed, road collapsed; single lane	one lane open with flagger - 4:48 pm
	73	31.5		6 miles north of Cromwell		1-2' water over rdwy still open undetermined	
						damage - now open - 2:30 p.m.	
	73	46.3		3 miles north of		1-2' water over rdwy still open undetermined	Combned
				Floodwood		damage	
	73	47.4		4 miles north of		1-2' water over rdwy still open undetermined	Combned
				Floodwood		damage - in process of closing 2:30 p.m.	
	73	27.4 SB		2 miles north of Cromwell		shoulder completely gone - passable but no	
						shoulder	
	200	196.2	TH65	Hwy 2	Hwy 65	Completely washed out	Local traffic only
	210	179				4 MILES east of McGregor - in process of closing	closed as of 2:30
						2:30 p.m.	
	210	179-190		McGregor	Tamarack		water over the road - State Patrol at each end routing traffic - 3:19 p.m
							Va sign shop going to fortify detour
	210	Jay Cook State		Jay Cooke Park		completely closed	
		Park					
	73	15		West of Moose Lake		Closed	Road is washed out
	73 & 27			West of Moose Lake	At the exit		West of Moose Lake, Gillespe Creek under water
	135	236	227	Hwy 210	Mahtowa	closed	change detour sb to Barnum and contact 511
	135	thru downtown		Duluth near ore dock	South bound only	closed between Central Ave and 26th Ave E/3	cleared and now open - 3:37 p.m.
		Duluth				different areas	



TH 23 Mission Creek Team Work!



Community response:

- Working with partners Cities and Counties including Duluth, Thompson, Carlton, Floodwood, Moose Lake, St. Louis County, Carlton County, Lake County, Pine County, Aitkin County.
- DNR (Jay Cooke Park)
- Minnesota Power (Hydro facilities on St. Louis River
- Support from the top



















Community response:

- FHWA and FEMA Training
- Local Meetings with Governor and Legislators
- Community Meetings
- Press Conferences





















MnDOT Damage Repair

MnDOT Forces

- Focus on reopening roads and making them safe for travel
- Set and remove road closure signing
- Have presence at road closures when necessary
- Replace washed out culverts
- Remove debris
- Fill in eroded areas
- Perform damage assessments



















MnDOT Major Damage Areas

- ▶ TH 210 in Jay Cooke
- TH 210 in Thomson
- TH 23 in Fond du Lac neighborhood
- ▶ TH 2 from Proctor to I–35



















The Lessons

- Practice for Emergencies.
- No injuries in the flood response!
- We have an awesome bunch of people that worked together as a team.
- Don't be afraid to ask for help. People are happy to do it.
- Communication, communication, communication.
- Document, document, document.
- Debrief. Share lessons learned and apply them in the future.

















